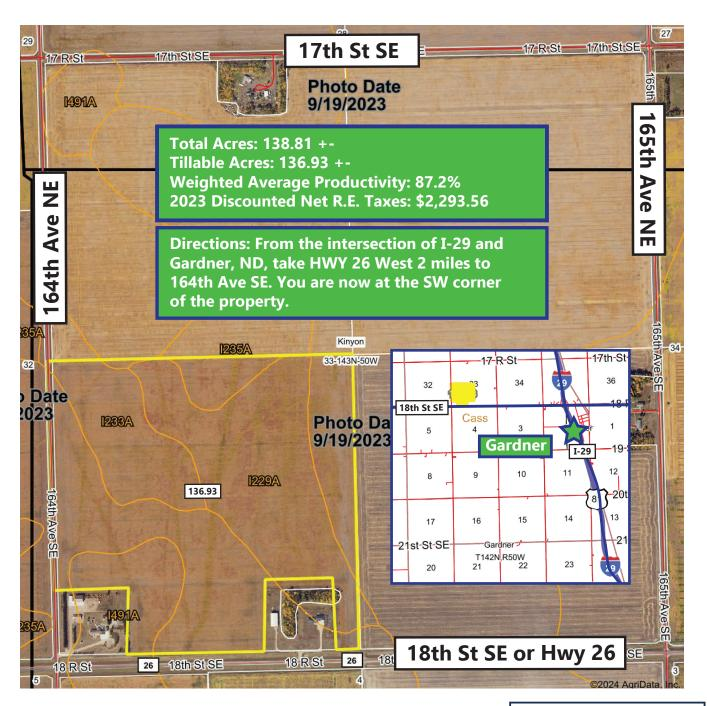
## For Sale Cass County, ND Farm Land SW <sup>1</sup>⁄<sub>4</sub> Section 33-143-50 Less 2 BLD Sites Approximately 138.81 Acres +-



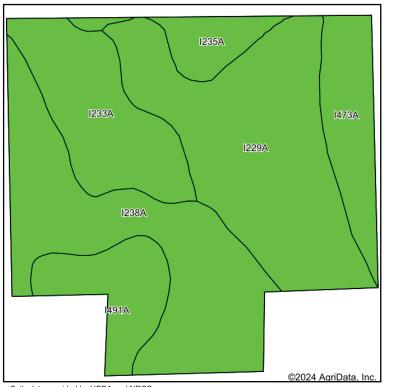


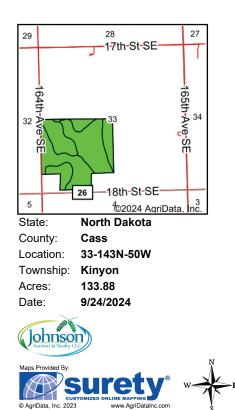
in case of error, typographical or otherwise. ALI information is subject to change without further notice **Steve D. Johnson** Real Estate Broker Auctioneer License #976 701-799-5213 steve@johnsonauctionandrealty com



3137 32nd Ave S, Ste 211 | Fargo, ND 58103 www.johnsonauctionandrealty. com

## For Sale Cass County, ND Farm Land SW <sup>1</sup>⁄<sub>4</sub> Section 33-143-50 Less 2 BLD Sites Approximately 138.81 Acres +-





Soils data provided by USDA and NRCS.

Area Symbol: ND017, Soil Area Version: 23							
Code	Soil Description	Acres	Percent of field	PI Legend	NonIrr Class *c	Productivity Index	*n NCCPI Overall
1229A	Fargo silty clay, 0 to 1 percent slopes	44.16	33.0%		llw	86	51
1238A	FargoHegne silty clays, 0 to 1 percent slopes	38.52	28.8%		llw	84	50
1233A	Fargo silty clay loam, 0 to 1 percent slopes	21.08	15.7%		llw	94	54
1473A	HegneFargo silty clay loams, 0 to 1 percent slopes	12.53	9.4%		llw	87	49
1491A	GalchuttFargo silty clay loams, 0 to 2 percent slopes	11.65	8.7%		lle	91	56
1235A	Fargo silty clay, depressional, 0 to 1 percent slopes	5.94	4.4%		IIIw	86	37
Weighted Average					2.04	87.2	*n 50.8

\*n: The aggregation method is "Weighted Average using all components"

\*c: Using Capabilities Class Dominant Condition Aggregation Method

Soils data provided by USDA and NRCS.



**Steve D. Johnson** Real Estate Broker Auctioneer License #976 701-799-5213 steve@johnsonauctionandrealty.com

\*All information contained herein is believed to be true but should be verified to the buyer's satisfaction in case of error, typographical or otherwise. ALI information is subject to change without further notice.



3137 32nd Ave S, Ste 211 | Fargo, ND 58103 www.johnsonauctionandrealty. com