

### **Directions:**

A: Directions: From HWY 75 and County Rd 14 on the North end of Wheaton, take HWY 14 East NE 4 miles to Hwy 11. Then go North 7 miles to 760th Street. Go East 1 mile. You are now at the SE corner of the property.

B: Directions: From Wheaton MN at the Intersection of HWY 75 and County RD 14, take HWY 14 East NE 4 miles to HWY 11. Then go North 7 miles to 760th Street. Go East 1 mile to 720th Ave. You are now at the SW corner of the property.

# For Sale Traverse County, MN Land For Sale SE 1/4 Section 24-129-46 Approximately 129.44 Acres +-





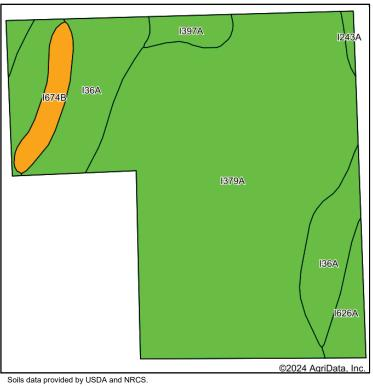


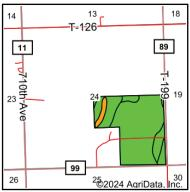
\*All information contained herein is believed to be true but should be verified to the buyer's satisfaction in case of error, typographical or otherwise. ALl information is subject to change without further notice.



# For Sale Traverse County, MN Land For Sale SE 1/4 Section 24-129-46 Approximately 129.44 Acres +-







State: Minnesota
County: Traverse
Location: 24-129N-46W
Township: Taylor East
Acres: 125.03
Date: 7/23/2024







Solis di	ata provided by USDA and NRCS.				•	3	3
Area Symbol: MN155, Soil Area Version: 18							
Code	Soil Description	Acres	Percent of field	PI Legend	NonIrr Class *c	Productivity Index	*n NCCPI Overall
1379A	DoranMustinka silty clay loams, 0 to 2 percent slopes	91.67	73.3%		llc	92	59
136A	Kittson loam, 0 to 2 percent slopes	19.93	15.9%		llc	100	64
I674B	Lohnes sandy loam, 2 to 6 percent slopes	4.46	3.6%		Ille	37	37
1626A	BeardenMustinka complex, 0 to 2 percent slopes	4.17	3.3%		lle	94	62
1397A	AntlerMustinka complex, 0 to 2 percent slopes	4.11	3.3%		lle	88	58
1243A	Doran clay loam, 0 to 2 percent slopes	0.69	0.6%		llc	98	57
Weighted Average					2.04	91.3	*n 59.1

<sup>\*</sup>n: The aggregation method is "Weighted Average using all components"

Soils data provided by USDA and NRCS.



\*All information contained herein is believed to be true but should be verified to the buyer's satisfaction in case of error, typographical or otherwise. ALI information is subject to change without further notice.



<sup>\*</sup>c: Using Capabilities Class Dominant Condition Aggregation Method

# For Sale Traverse County, MN Land For Sale W ½ Section 19-129-45 Approximately 295.83 Acres +-





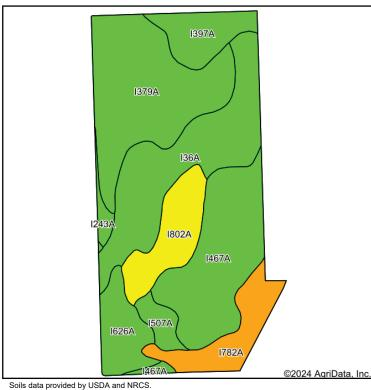


\*All information contained herein is believed to be true but should be verified to the buyer's satisfaction in case of error, typographical or otherwise. ALI information is subject to change without further notice.



# For Sale Traverse County, MN Land For Sale W ½ Section 19-129-45 Approximately 295.83 Acres +-

В



13 18 17 T=126 24 89 99 30 ©2024 AgriData, Inc.

State: Minnesota
County: Traverse
Location: 19-129N-45W

Township: **Tintah**Acres: **282.61**Date: **7/30/2024** 







Area S	Area Symbol: MN155, Soil Area Version: 18						
Code	Soil Description	Acres	Percent of field	PI Legend	NonIrr Class *c	Productivity Index	*n NCCPI Overall
1379A	DoranMustinka silty clay loams, 0 to 2 percent slopes	70.30	24.8%		llc	92	59
136A	Kittson loam, 0 to 2 percent slopes	59.97	21.2%		llc	100	64
1467A	Bearden silt loam, 0 to 2 percent slopes	58.18	20.6%		lle	93	60
1802A	Clontarf sandy loam, 0 to 2 percent slopes	24.77	8.8%		Ills	62	48
1782A	Ludden silty clay loam, 0 to 1 percent slopes, frequently flooded	22.24	7.9%		VIw	20	43
1626A	BeardenMustinka complex, 0 to 2 percent slopes	18.42	6.5%		lle	94	62
1397A	AntlerMustinka complex, 0 to 2 percent slopes	18.28	6.5%		lle	88	58
1507A	Glyndon loam, 0 to 2 percent slopes	7.14	2.5%		lle	89	51
1243A	Doran clay loam, 0 to 2 percent slopes	3.31	1.2%		llc	98	57
	Weighted Average				2.40	85.5	*n 57.9

<sup>\*</sup>n: The aggregation method is "Weighted Average using all components"

Soils data provided by USDA and NRCS.



\*All information contained herein is believed to be true but should be verified to the buyer's satisfaction in case of error, typographical or otherwise. ALI information is subject to change without further notice.



<sup>\*</sup>c: Using Capabilities Class Dominant Condition Aggregation Method

# For Sale Traverse County, MN Land For Sale E ½ NE ¼ Section 19-129-45 Approximately 80.00 Acres +-





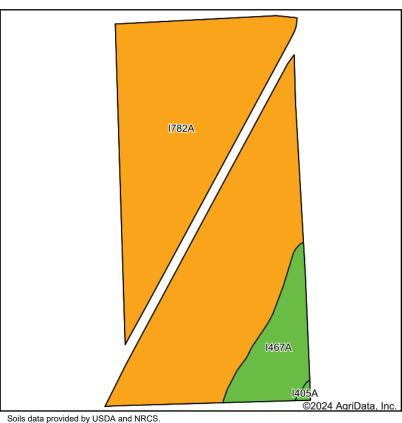


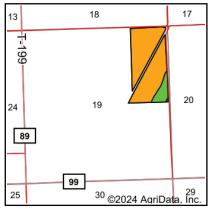
\*All information contained herein is believed to be true but should be verified to the buyer's satisfaction in case of error, typographical or otherwise. ALI information is subject to change without further notice.



### For Sale Traverse County, MN Land For Sale E 1/2 NE 1/4 Section 19-129-45 **Approximately 80.00 Acres +-**







State: Minnesota County: **Traverse** Location: 19-129N-45W

Township: Tintah 68.65 Acres: Date: 7/30/2024







Soils data	provided	by USDA	and NRCS.

Area Symbol: MN155, Soil Area Version: 18							
Code	Soil Description	Acres	Percent of field	PI Legend	NonIrr Class *c	Productivity Index	*n NCCPI Overall
1782A	Ludden silty clay loam, 0 to 1 percent slopes, frequently flooded	61.52	89.6%		VIw	20	43
I467A	Bearden silt loam, 0 to 2 percent slopes	6.94	10.1%		lle	93	60
1405A	Antler clay loam, 0 to 2 percent slopes	0.19	0.3%		lle	89	58
	Weighted Average					27.6	*n 44.8

<sup>\*</sup>n: The aggregation method is "Weighted Average using all components"

Soils data provided by USDA and NRCS.



\*All information contained herein is believed to be true but should be verified to the buyer's satisfaction in case of error, typographical or otherwise. ALI information is subject to change without further notice.

Steve D. Johnson **Real Estate Broker** Auctioneer License #976 701-799-5213 steve@johnsonauctionandrealty com



3137 32nd Ave S, Ste 211 | Fargo, ND 58103 www.johnsonauctionandrealty.com

<sup>\*</sup>c: Using Capabilities Class Dominant Condition Aggregation Method



### SE 1/4 Section 24-129-46

**Total Acres: 129.44 +- Tillable Acres: 126.05 +-**

**Weighted Average Productivity: 91.2%** 

2024 R.E. Taxes: \$3,524.00



### W 1/2 Section 19-129-45

Total Acres: 295.83 +-Tillable Acres: 282.61 +-

**Weighted Average Productivity: 85.5%** 

2024 R.E. Taxes: \$7,622.00



### E 1/2 NE 1/4 Section 19-129-45

Total Acres: 80.00 +-Tillable Acres: 68.65 +-

**Weighted Average Productivity: 27.6%** 

2024 R.E. Taxes: \$1,332.00

**Total Acres: 505.27 +- Total RE Taxes: \$12,478** 



\*All information contained herein is believed to be true but should be verified to the buyer's satisfaction in case of error, typographical or otherwise. ALI information is subject to change without further notice.



701-799-5213 steve@johnsonauctionandrealty.com 3137 32nd Ave S, Ste 211 | Fargo, ND 58103 www.johnsonauctionandrealty.com