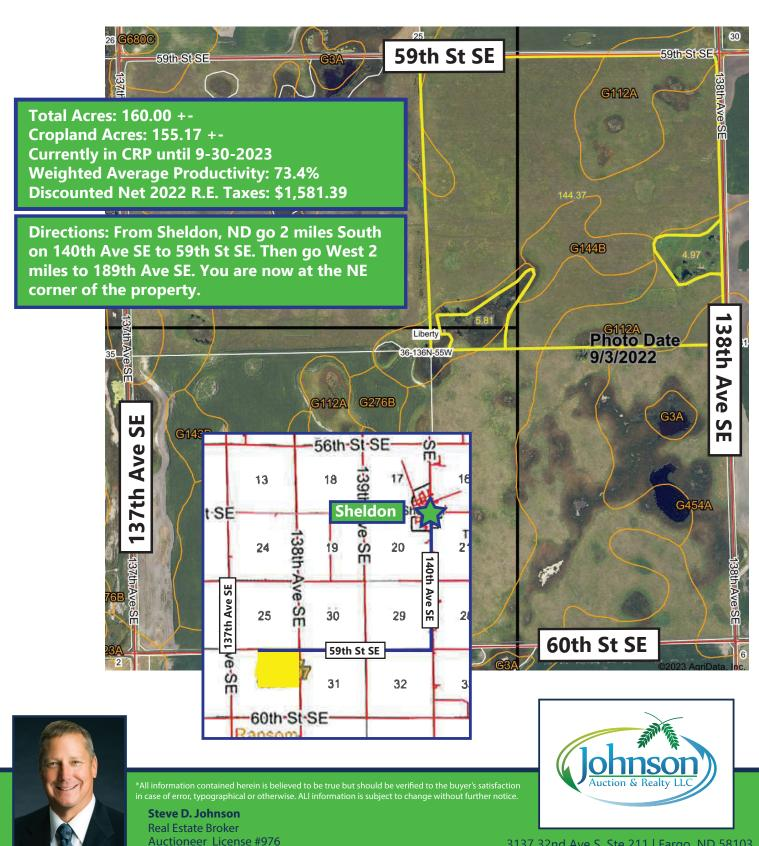
Ransom County ND Farmland For Sale NE 1/4 Section 36-136-55 Approximately 160.00 Acres +-

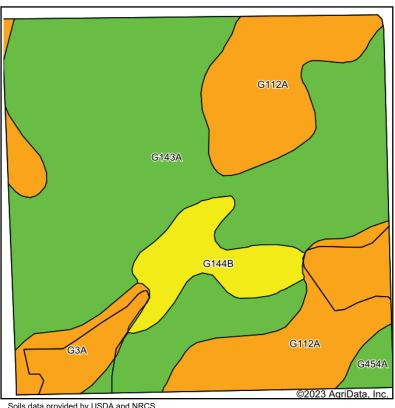


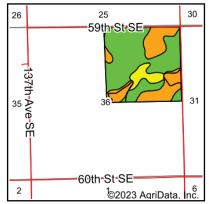
701-799-5213

steve@johnsonauctionandrealty com

3137 32nd Ave S, Ste 211 | Fargo, ND 58103 www.johnsonauctionandrealty.com

Ransom County ND Farmland For Sale NE 1/4 Section 36-136-55 **Approximately 160.00 Acres +-**





North Dakota State: Ransom County:

Location: 36-136N-55W Township: Liberty

Acres: 155.15 Date: 5/25/2023







Soils data provided by USDA and NRCS.	Soils dat	a provided	by l	JSDA and	NRCS.
---------------------------------------	-----------	------------	------	----------	-------

Area Symbol: ND073, Soil Area Version: 26										
Code	Soil Description	Acres	Percent of field	PI Legend	NonIrr Class *c	Productivity Index	*n NCCPI Overall			
G143A	BarnesSvea loams, 0 to 3 percent slopes	92.11	59.4%		llc	85	59			
G112A	HamerlyTonkaParnell complex, 0 to 3 percent slopes	41.27	26.6%		llw	58	43			
G144B	BarnesBuse loams, 3 to 6 percent slopes	11.39	7.3%		IIIe	69	56			
G3A	Parnell silty clay loam, 0 to 1 percent slopes	7.99	5.1%		Vw	25	28			
G454A	Glyndon loam, 0 to 2 percent slopes	2.39	1.5%		lle	77	50			
	Weighted Average					73.4	*n 52.8			

*n: The aggregation method is "Weighted Average using all components"

*c: Using Capabilities Class Dominant Condition Aggregation Method Soils data provided by USDA and NRCS.



*All information contained herein is believed to be true but should be verified to the buyer's satisfaction in case of error, typographical or otherwise. ALI information is subject to change without further notice.



